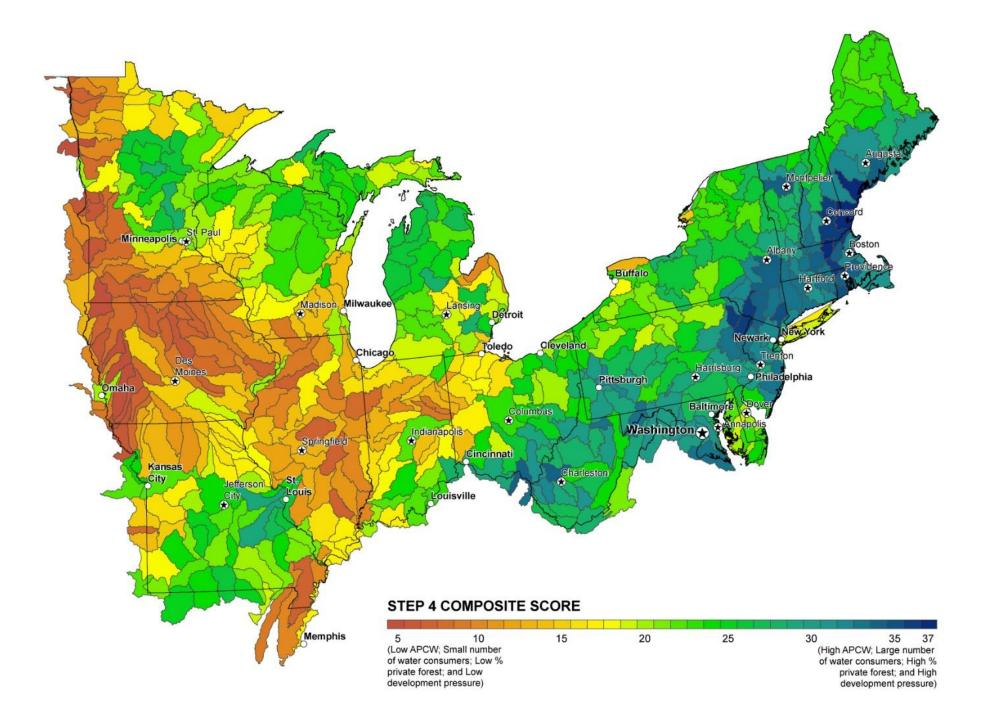
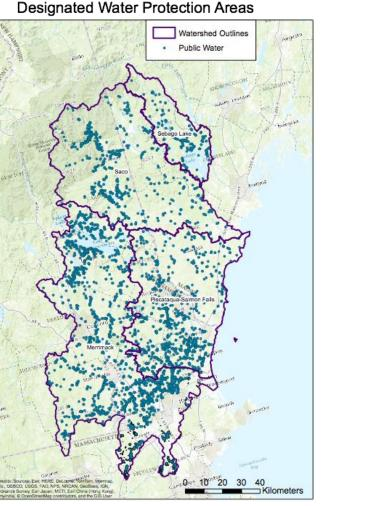
# Tapping our Forests: Investments in Healthy Watersheds for Drinking Water

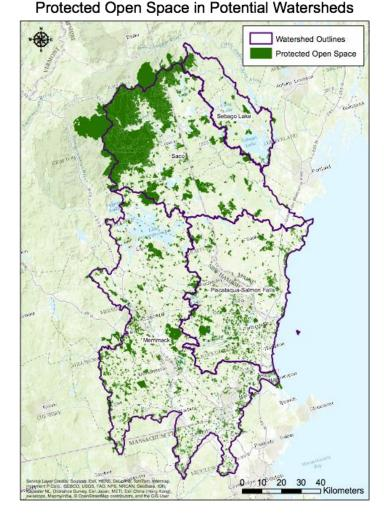
Marcy Lyman, Paul Susca, John O'Neill, Jeff Lerner, Spencer Meyer

Session 1-E Regional Conservation Partnership Network Gathering Nashua, NH November 16, 2017



# WATER SUPPLIES AND LAND CONSERVATION







#### Paul Susca - NH Department of Environmental Services

## New Hampshire's Drinking Water Land Protection Plan

2017 RCP Gathering

# WHY A PLAN, AND WHY NOW?

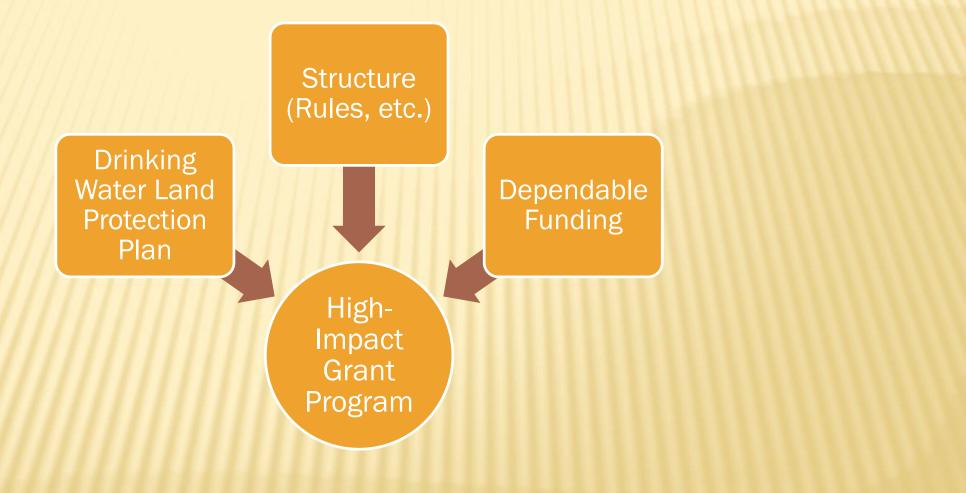
- × Need
  - + Water supply protection a high priority for land conservation organizations
  - + Multiple data sets create confusion
  - + Land conservation orgs ask for clarity
- × Opportunity
  - + Drinking Water and Groundwater Trust Fund

# Methyl Tertiary Butyl Ether (MtBE) Lawsuit


 \$90 million legal <u>settlement</u> (2013) NHDE MtBE Remediation Bureau
 \$236 million judgment (2015) Drink Water & Groundwater Trust Fund directed by DW&GW Advisory Commission

"This is the most significant environmental victory in the history of the state." NH Attorney General Joseph Foster

### THE IDEAL WATER SUPPLY LAND PROTECTION GRANT PROGRAM



# HOW DO WE GET THERE?



### PARALLEL PROCESSES

### PLAN

- NHDES formed advisory group to develop consensus on High Priority Water Supply Lands and next steps
  - + <u>Progress Report</u> makes the case for protecting water supply lands and identifies HPWSL

## **GRANT PROGRAM**

- DW & GW Advisory Commi\$\$ion decides on broad outline
- \* "Rules Committee" established
- DWGWA Commi\$\$ion makes first round of loans & grants

Advisory Commi\$\$ion works with stakeholders and NHDES to finalize HPWSL, decide technical and program issues.

- Finalize\* and publish the Plan and HPWSL data set
- Develop guidance and training materials, grant application and criteria (pending)
- Rules Committee designs program, adopts rules
- Next grant round apps due September 2018?

# **ADVISORY GROUP**

- × NH Water Works Assoc.
- × 4 Public water systems
- × 5 Land trusts, etc.
- × NH Planners Assoc.



- × NH Association of Regional Planning Commissions
- × NH Assoc. of Conservation Commissions
- × Marcy Lyman

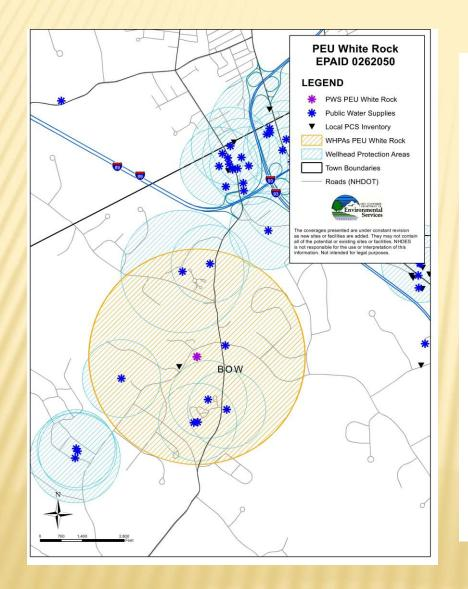
## WATER SUPPLY LANDS IN NEW HAMPSHIRE GENERALLY CONSIST OF

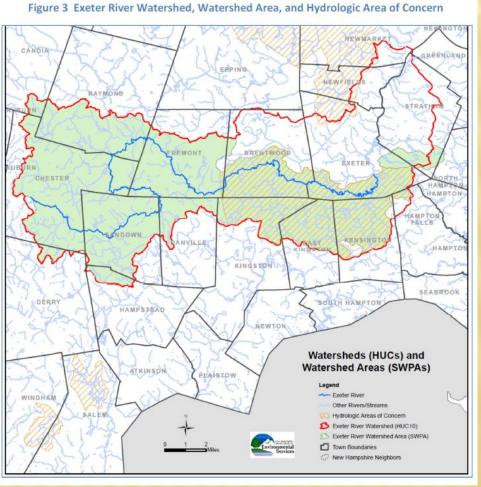
1. Water supply watersheds

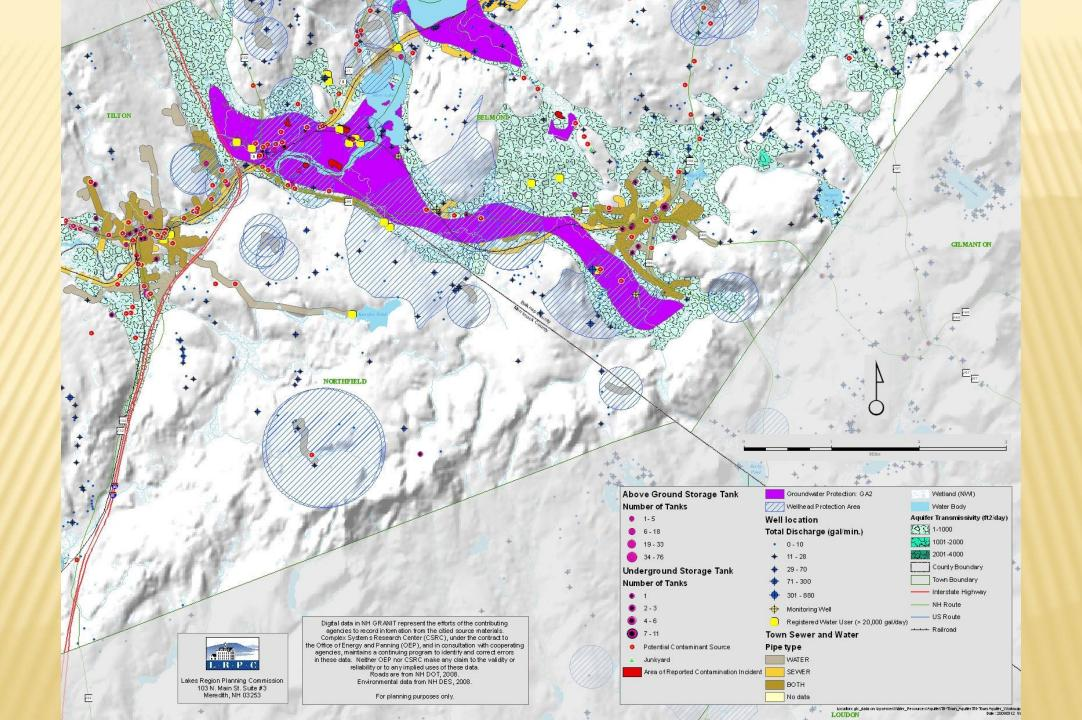
2. Wellhead protection areas (WHPAs) for public water system (PWS) wells

3. Potential future public water supply sources, such as stratified-drift aquifers

# HIGH PRIORITY - WHPAS, HACS, SDA







# SUMMARY WATER SUPPLY LANDS (NH)

#### Table 1 Water Supply Lands in N.H.

Categories of water supply lands	Land in Each Category		Percent	Percent	Unprotected, Undeveloped Land	
	Acres	% of State	Permanently Conserved*	Developed**	Acres	% of State
<ol> <li>Water supply watersheds</li> </ol>	4,136,020	70	27	6.8	2,762,963	47
Hydrologic Areas of Concern (HACs)	454,755	7.7	37	10	241,014	4.1
2. Wellhead Protection Areas (WHPAs)	387,529	6.5	11	19	266,496	4.5
3. Stratified-Drift Aquifers (SDAs)	711,717	12	13	23	451,962	7.6
High-Yield SDAs (>= 1,000 ft <sup>2</sup> /day)	166,448	2.8	14	25	102,434	1.7
High-Priority Water Supply Lands (HACs + WHPAs +	930,138	16	24	15	561,930	9.5
High-Yield SDAs)***	550,158		27	15	501,550	5.5

\* Based on NH GRANIT Conservation Lands data

\*\*Based on National Land Cover Database 2011, inferred from satellite imagery.

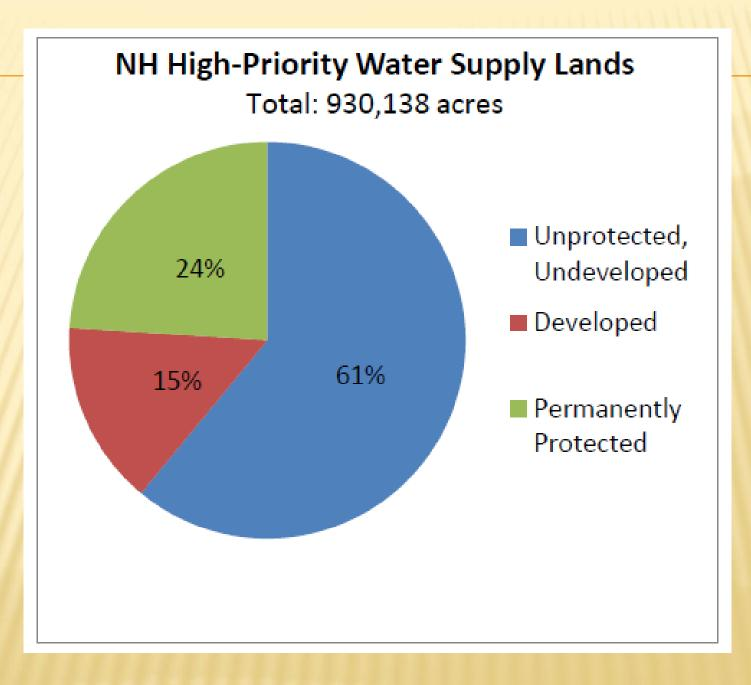
\*\*\* Totals do not necessarily add up due to rounding and overlap.

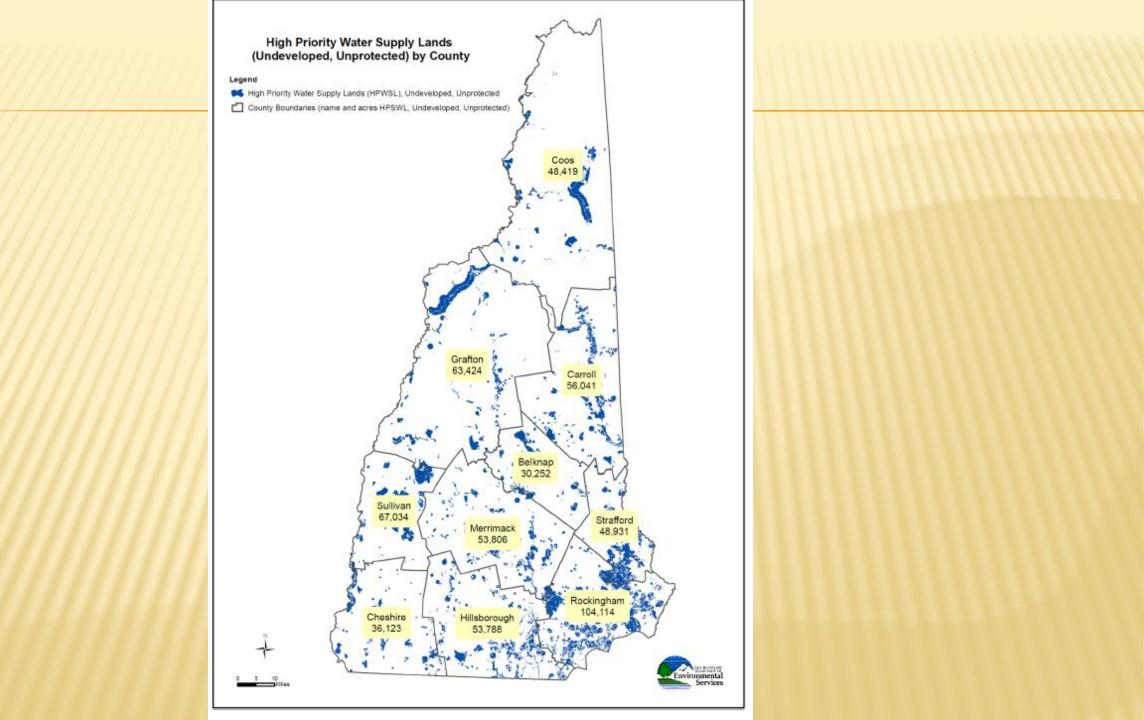
# PRIORITY WATER SUPPLY LANDS

#### Table 2 Acreage of High-Priority Water Supply Lands

Catagory	High Priority		Unprotected, Undeveloped High- Priority Water Supply Lands	
Category	Description and % of State	Unprotected as % of State	Acres	% of State
Wellhead Protection Areas (WHPAs) for public water system wells	WHPAs for all community water systems 6.5	5.8	266,496	4.5
Water Supply Watershed Areas for surface sources used by public water systems	Hydrologic Areas of Concern* 7.7	4.9	241,014	4.1
High-Yield Aquifers – potential future water supplies	Stratified-drift aquifers where minimum transmissivity >= 1,000 ft <sup>2</sup> /day 2.8	2.4	102,434	1.7
TOTAL	16	12	561,930	9.5

\*Provisional – water suppliers will be invited to suggest adjustments for their respective watersheds. \*\*Preliminary estimate based on watersheds in N.H. where PAAs have been delineated.







+ Identify top-tier lands ("Highest Priority")?

- + Adjust Hydrologic Areas of Concern (within watersheds) based on PWS input
- + Develop cost estimate?
- + Draft Plan, solicit public input, publish Plan
- + Publish HPWSL dataset
- + Develop guidance and training materials
- + Provide TA and training

# QUESTIONS

- **×** How does 9.5% strike you?
- × What should the "Plan" consist of?
- x How to estimate cost of protection?
- **×** How to estimate demand for grants?

# Tapping our Forests: Investments in Healthy Watersheds for Drinking Water

Marcy Lyman, Paul Susca, John O'Neill, Jeff Lerner, Spencer Meyer

Session 1-E Regional Conservation Partnership Network Gathering Nashua, NH November 16, 2017

# City of Manchester, NH

# Water Supply Protection History

- 1871 City chooses Lake Massabesic for drinking water supply.
- 1871-1950 Over 400 deeds are bought compiling 8,000 acres of buffers around Lake Massabesic and its associated ponds and streams.
- Properties are managed as working forests for water treatment.
- Property taxes become a significant challenge from 1970-present as most of the land is out of Manchester and forbidden from Current Use Program tax relief.

# The New Age of Land Protection

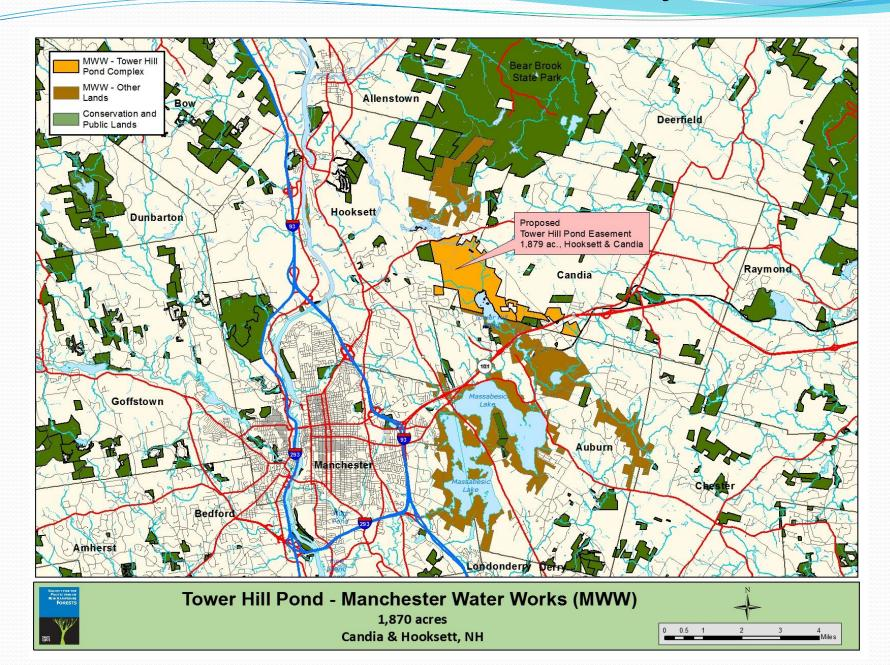
- Manchester Water Works forms a working group with Forest Society, Southeast Land Trust and Bear-Paw Regional Land Trust to explore sale of conservation easements.
- Tower Hill Project is selected as pilot project.
- Forest Society takes first project and runs with it.
- As project budget numbers are solidified, new opportunities become reality: Three additional land purchases made in anticipation of project completion.



#### Tower Hill Pond Easement Project 1,870 acres, Candia & Hooksett, NH

Manchester Water Works Society for the Protection of New Hampshire Forests

#### **Tower Hill Pond Easement Project**



# **Three Additional Lands**

- Vaillancourt Property: 21 acres in Auburn, NH. Very close to Lake Massabesic. Property abuts a major wetland complex which feeds a major tributary to Lake Massabesic. Purchase Price \$100,000.
- Harrison Trust Property: 6 acres in Hooksett, NH abutting Tower Hill Complex. It has a ROW access, a building lot, and designated prime wetlands. Purchase price \$22,000.
- Babin Property: 2 acres in Auburn, NH. Purchase price \$470,000.

# Land Acquisition Plan

- Currently MWW owns 400+ deeds, totaling over 8,000 acres and were bought for \$2.6 million (mostly before 1950).
- Vacant land in watershed is around 400 properties, totalling almost 8,000 acres, with an assessed value of \$32 million.
- Homes with backland are around 300 properties, totaling 5,000 acres, with an assessed value of \$76 million (The home costs need to be removed).

# **Treatment Cost Savings**

- Taste and Odor Problems from high algae levels
  - Increased ozone treatment.
  - More pressure on carbon filters.
  - Increased use of chlorine/chloromines.
- Turbitity levels
  - Cost of more filter backwashes.
  - Cost of more sludge disposal.

# Using Watershed Property Assets to Fund Conservation Efforts

- Easement sales to buy properties, cleanup troubled sites, or buy easements on properties.
- Win/win for water utility and community.
- Great news/public relations for water supply.
- Leaves Board Members feeling good.
- Permanently protects land that many think is already permanently protected but is not.

# Tapping our Forests: Investments in Healthy Watersheds for Drinking Water

Marcy Lyman, Paul Susca, John O'Neill, Jeff Lerner, Spencer Meyer

Session 1-E Regional Conservation Partnership Network Gathering Nashua, NH November 16, 2017

## Tapping our Forests: Investments in Healthy Watersheds for Drinking Water

Healthy Watersheds Consortium Grant Program

Jeff Lerner U.S. Endowment for Forestry & Communities Healthy Watersheds Consortium Grant Program

A partnership to accelerate watershed protection



**U.S. Endowment** for Forestry and Communities

United States Department of Agriculture

### **U.S. Endowment for Forestry and Communities**

- Created in 2006 at request of U.S., Canadian governments
- 501 c(3) Public Charity; ~\$200 million perpetual endowment
- Based in Greenville, S.C.; 8 staff
- Extensive partnerships with USDA Forest Service, NRCS, DOD
- No management fees charged to EPA—100% of EPA funds to projects
- Consulting help from Jeff Lerner, Kitty Weisman, Todd Gartner (WRI)



# Challenge: National Impact with Available \$\$?

- How to accelerate the protection of watersheds in relatively good condition?
- Learn from the best
  - World Resources Institute Watershed Protection Success Factors
  - Bonneville Environmental Foundation: Long-term funding, social support
- Seek high financial leverage projects
  - Modest HWC grant to tap big money from others
- Proactively seek partnerships



## Healthy Watersheds Consortium Grant Program

- Focus: large-scale, landscape protection (land)
- Use modest HWC award to leverage results
- ~\$3 M available for grants (EPA, NRCS, Endowment)
- **3 funding categories:** 
  - Watershed Action Projects—quick, high-leverage results
  - Building Watershed Protection Capacity—social, human
  - Advancing the State of Practice—technologies, practices



## HWC Year 1&2 Awards Summary

- \$4.2 million awarded
- 25 awards; 20 NGOs and 1 State agency, 1 Tribe, 1 publicly owned water utility, 1 local government consortium, 1 Consulting firm
- Expected Results:
  - 586,000 acres/>50 stream miles protected in next 3 years
  - 7.5 million acres additional protection possible (20 years)






# Pacific Forest Trust – California

- Healthy Watersheds California
- Advancing the State of Practice/\$225,000/3 years
- Goal: 7 million acres to be protected and restored
- Generate \$4.25 billion WIFIA, SRF, beneficiaries pays
- State policy: watershed management funding on par with dams, etc.
- Why? Game Changer with potential large acreage impacts, replicable model



## **Downeast Salmon Federation - Maine**

- Permanently Protecting Largest Rivers in Eastern Maine
- Building Watershed Protection Capacity/\$150,000 over 3 years
- Goal: 80% of habitat corridors in Washington County by 2025
- Protect stream corridors faster 10 miles/year.
- Why? Ecologically intact; available inexpensive land; passion of salmon anglers; fishery helps local economy



### **Downeast Conservation Network - Maine**

- 11 member network, land trusts, educational institutions, applied conservation organizations
- Increased community engagement via workshops
- Goal: 15,000 acres of critical watershed lands
- Building Watershed Protection Capacity/ \$150,000/3 years
- Bonus: potential for hundreds of thousands of acres of watershed protection on timber company lands.



### **Foothills Land Conservancy – North Carolina**

- Catawba Wateree Clean Water Initiative
- Building Watershed Protection Capacity/ \$175,000/3 years
- Goal: 50,000 acres of critical watershed lands
- 18 water utilities/create a source water protection fund.
- Why? Drinking water source for 2 million people; transferable funding model



**U.S. Endowment** for Forestry and Communities

### **Chagrin River Watershed Partners - Ohio**

- Collaborating to Protect Ohio's Central Lake Erie Basin Watersheds
- Building Watershed Protection Capacity/ \$200,000/3 years
- Goal: 30,000 acres of watershed lands, 425 miles of streams
- Work with 75 local communities to protect watersheds
- Why? Community engagement; Local policies; SRF funds

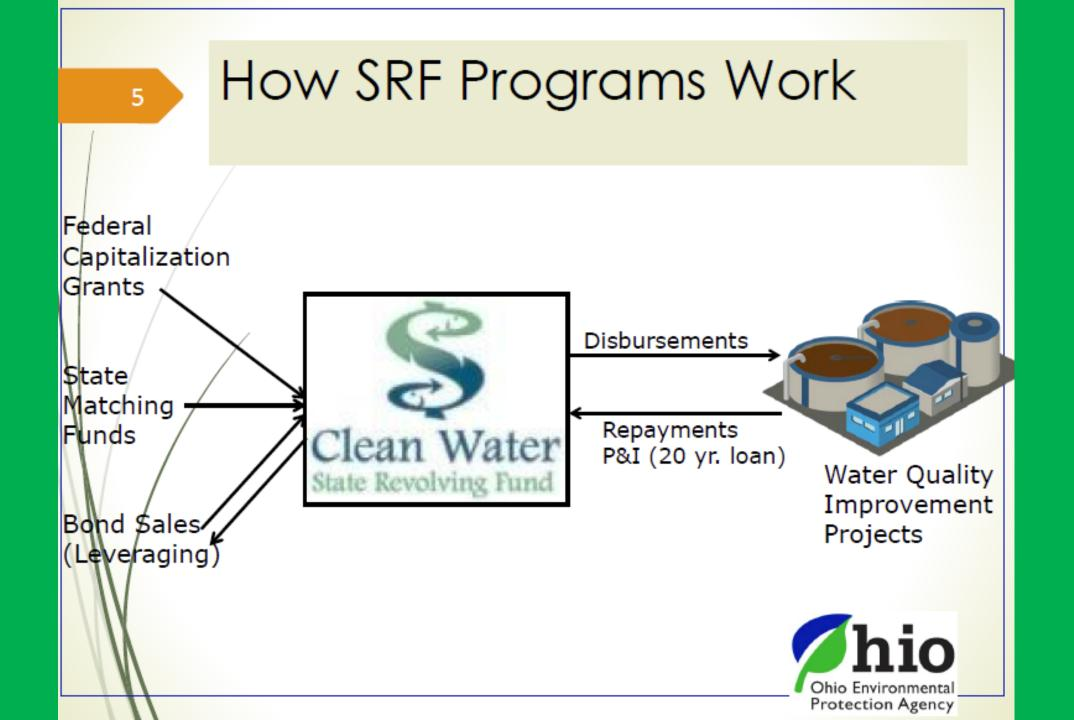




### **Trust for Public Land - California**

- Clean Water State Revolving Loan Fund to secure >\$150 million
- Goal: Protect >150,000 acres of watershed forests
- Watershed Action Project/\$200,000/3 years
- Bonus: SRFs for watershed protection





# Problem with a Loan Program



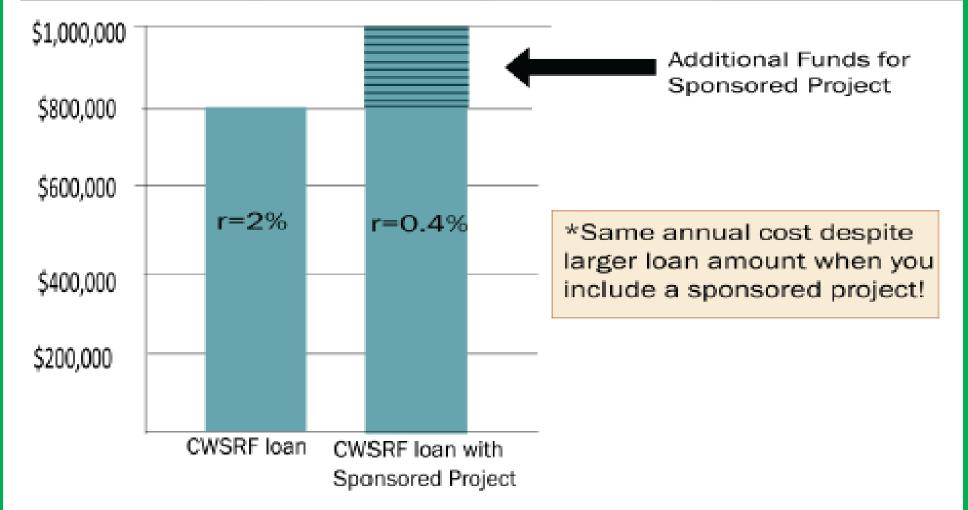
This generates revenue thru P&I payments from sewer bills...

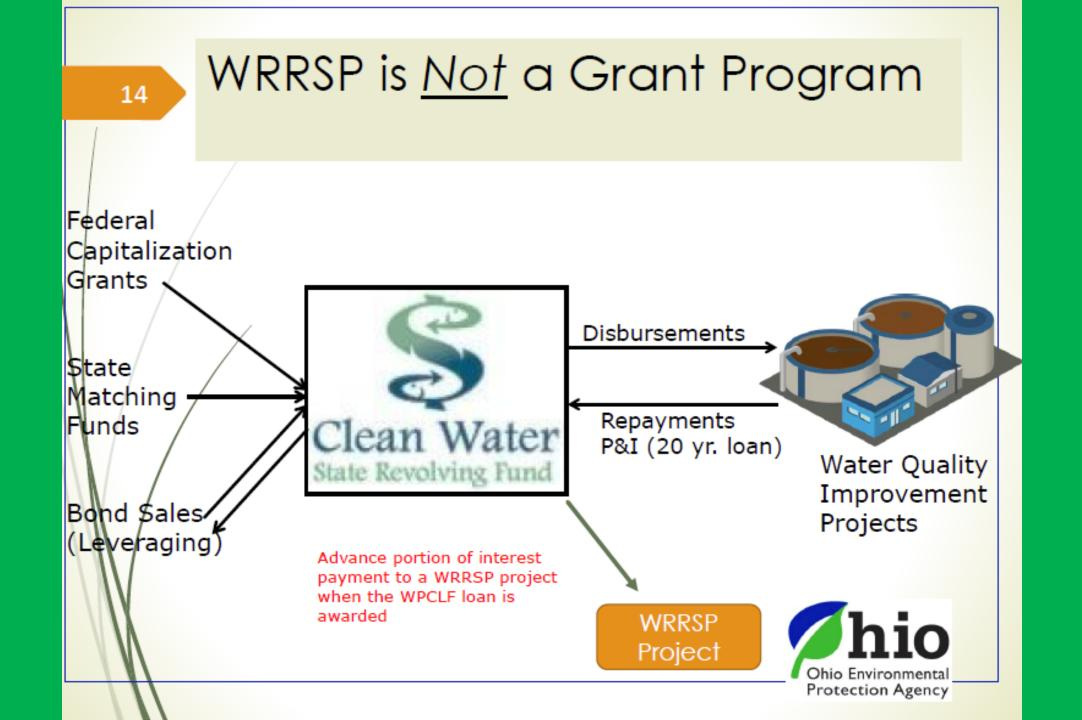
9

This doesn't...



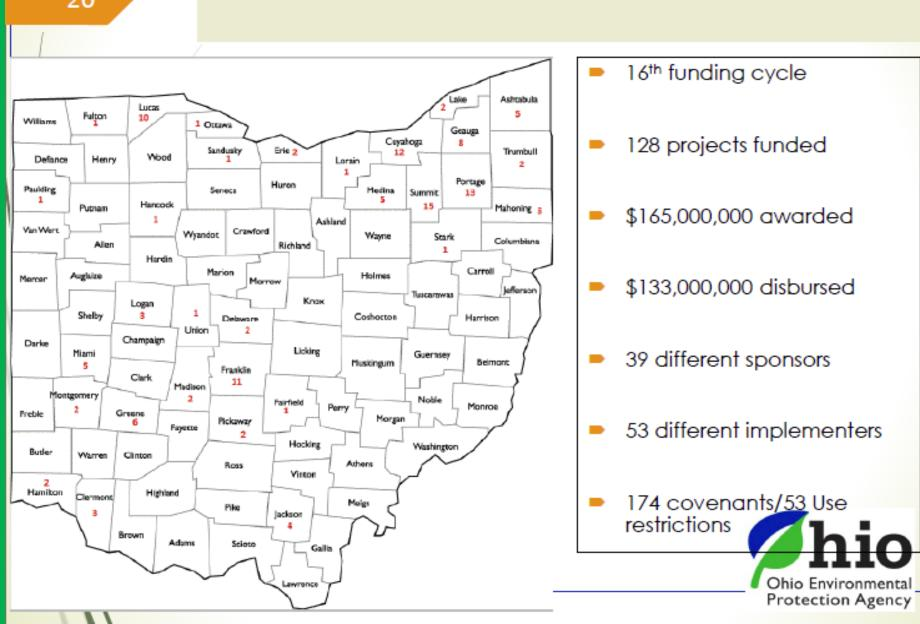
	Loan Amount	Interest Rate (r)	Annual Amortized Cost*
CWSRF Loan	\$800,000	2%	\$35,484
CWSRF Loan with Sponsored Project	\$1,000,000	0.4%	\$35,376





# WRRSP Results thru 8/2016

20



# **Program Assistance**

For questions or clarification please contact:

- Peter Stangel (peter@usendowment.org; 404-915-2763)
- Jeff Lerner (jalanlerner@gmail.com; 202-236-1883)
- Also EPA and NRCS technical assistance

### www.usendowment.org/healthywatersheds







# Tapping our Forests: Investments in Healthy Watersheds for Drinking Water

Marcy Lyman, Paul Susca, John O'Neill, Jeff Lerner, Spencer Meyer

Session 1-E Regional Conservation Partnership Network Gathering Nashua, NH November 16, 2017



Meyer: Sebago Clean Waters, RCP Gathering

11.16.17

	Largest Water Users	Gallons/Year	
	Calpine	502,860,952	
100	Texas Instruments	261,244,236	
NY'S	Sappi Fine Paper	204,481,508	
***	ON Semiconductor (Fairchild)	119,671,024	
and the second s	Yarmouth Water District	114,945,908	
	EcoMaine	89,870,704	
	Maine Medical Center	77,959,552	

58,982,792

42,312,116

53,384,760

1,525,713,552

### The Context

- The Greater Portland area is home to 1/5 of Maine's population and many of its fastest growing businesses
- Since 1869, municipal drinking water has come from Sebago Lake and its watershed
- Portland Water District is a quasi municipal non-profit
- 6.5 Billion Gallons in 2016:
  - 52% residential users
  - 22% largest water users



**B&G** Foods

**All Breweries** 

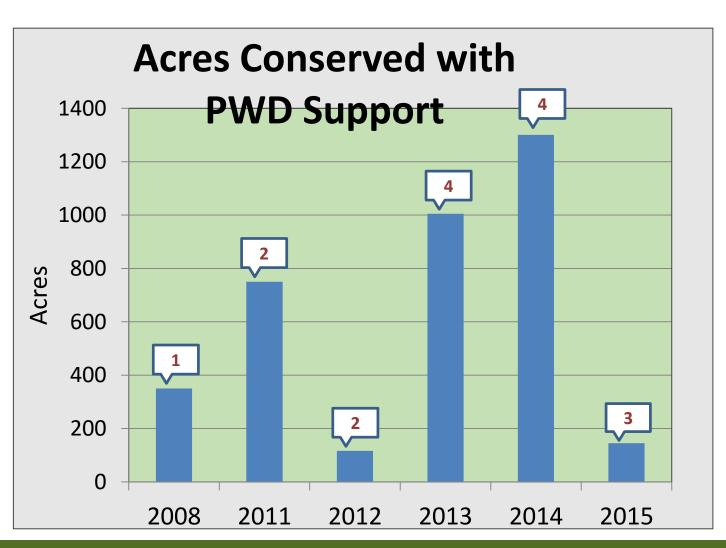
**Total Consumption** 

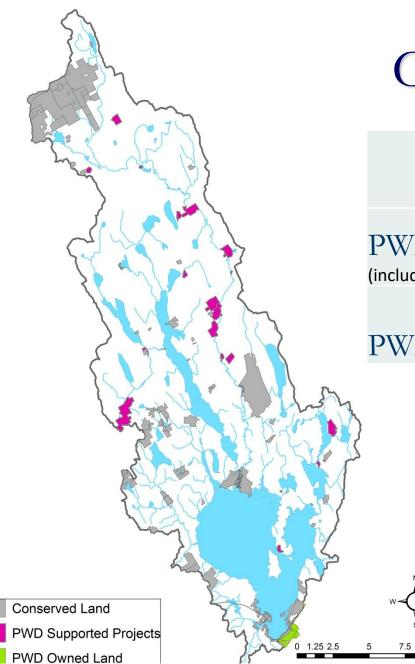
Portland Housing Authority

# Portland Water District Watershed Land Conservation Initiative



- Began in 2007, informally
- Created formal program in 2013
- PWD will fund up to 25% of conservation transactions
- Projected ~ \$6M over next
   25 years
- Works primarily with two local land trusts
- 18 total projects,  $\sim$ 4,000 ac





# Cost of Protection

		Appraised value/ac		Leverage
PWD Fee-owned Lands (includes some donations and swaps)	52	\$ 607,363	\$ 57,440	10.6 x
PWD Easement Grants	4,056	<b>\$ 1,66</b> 0	\$ 126	13.2 x

Goal: Protect 25% of watershed \$24-36 million



#### 11.16.17

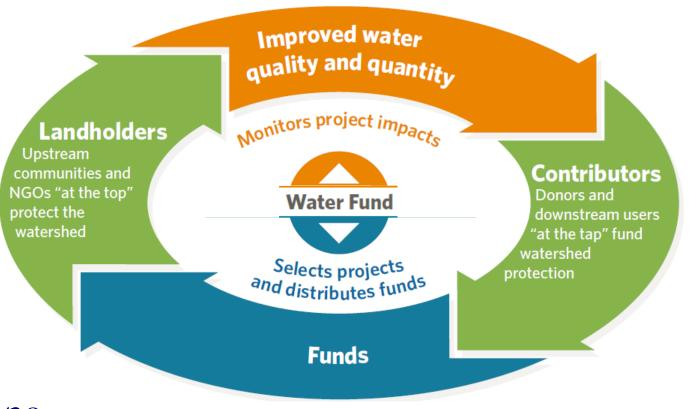
10

### **The Opportunity**

- <u>Collaborate</u> to identify the highest priority places and increase the pace of land protection
- <u>Create</u> new sources of private and public funding for watershed conservation
- Engage large water users and the general public to increase awareness and action

# How We're Working

- Conservation planning
- Large water user interviews
- Economic Impact Case
- New Water Fund Sources
  - Private foundation
  - Brewery engagement
  - State revolving funds
- Communications & Marketing





Perfect **Clean** Refreshing **Usable** Use A Lot Safe Tasty Spring **Resource** Cool Great Potable

# Value Proposition

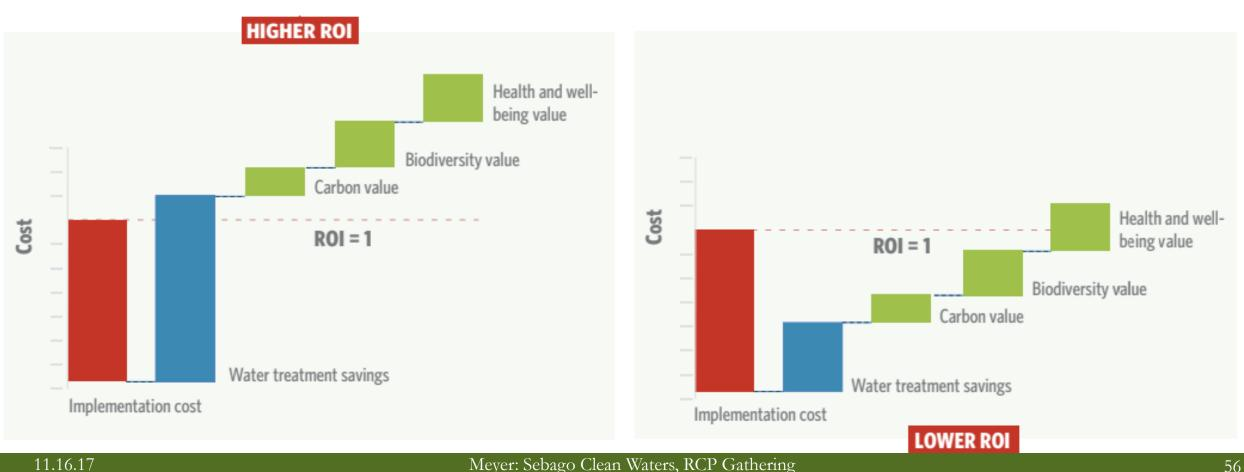
"Cost-savings is a huge benefit. Water is cheaper because we don't have to filter it as much, and it's a huge input for what we do. Portland has more than two dozen local breweries and this is likely why."

"People coming as tourists want to see pristine lakes. If they fall off their canoe, they don't freak out. It's a huge selling point for the whole state."

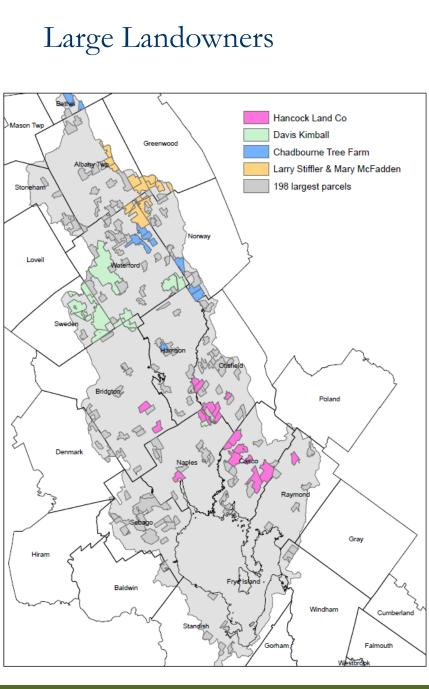
"Maine is the most sparsely populated state on the East Coast. There's not a lot of development where that water comes from."

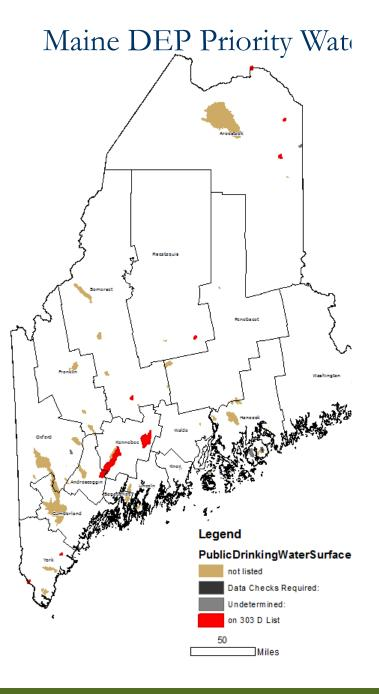


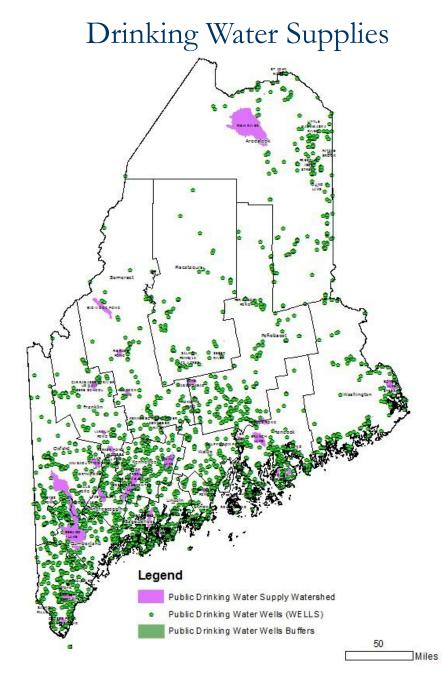
### Co-Benefits: Added Return on Investment

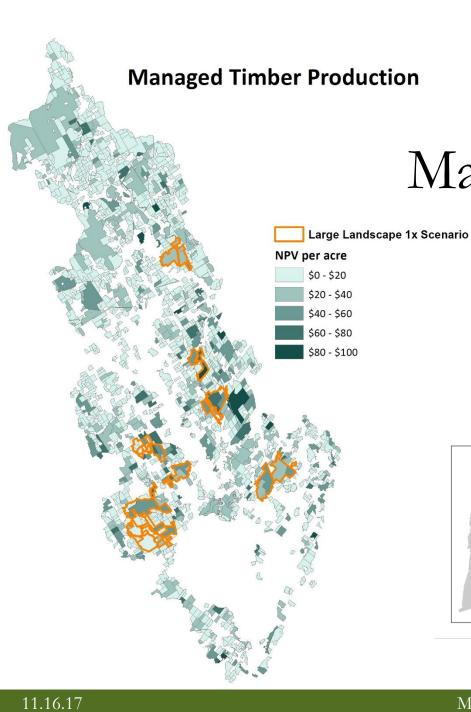


Meyer: Sebago Clean Waters, RCP Gathering



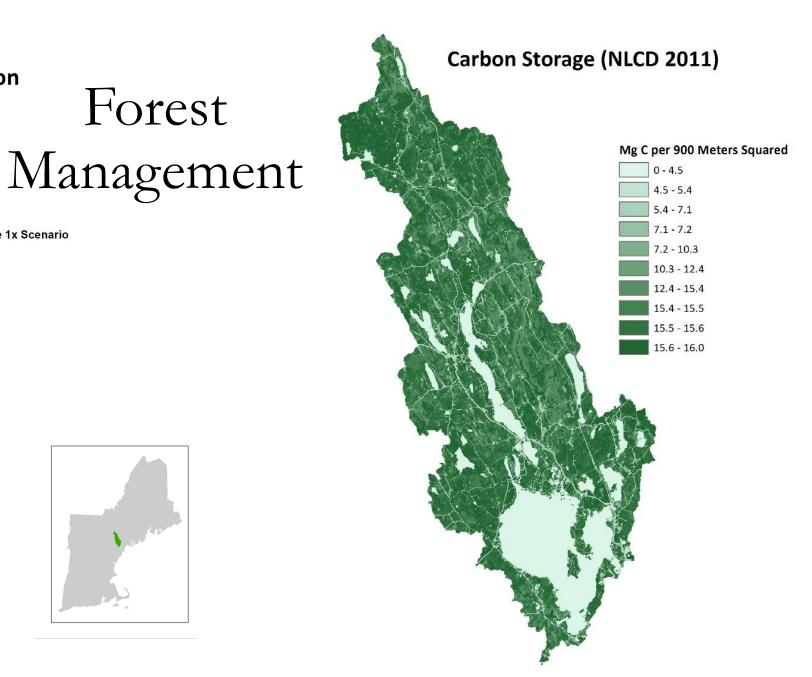






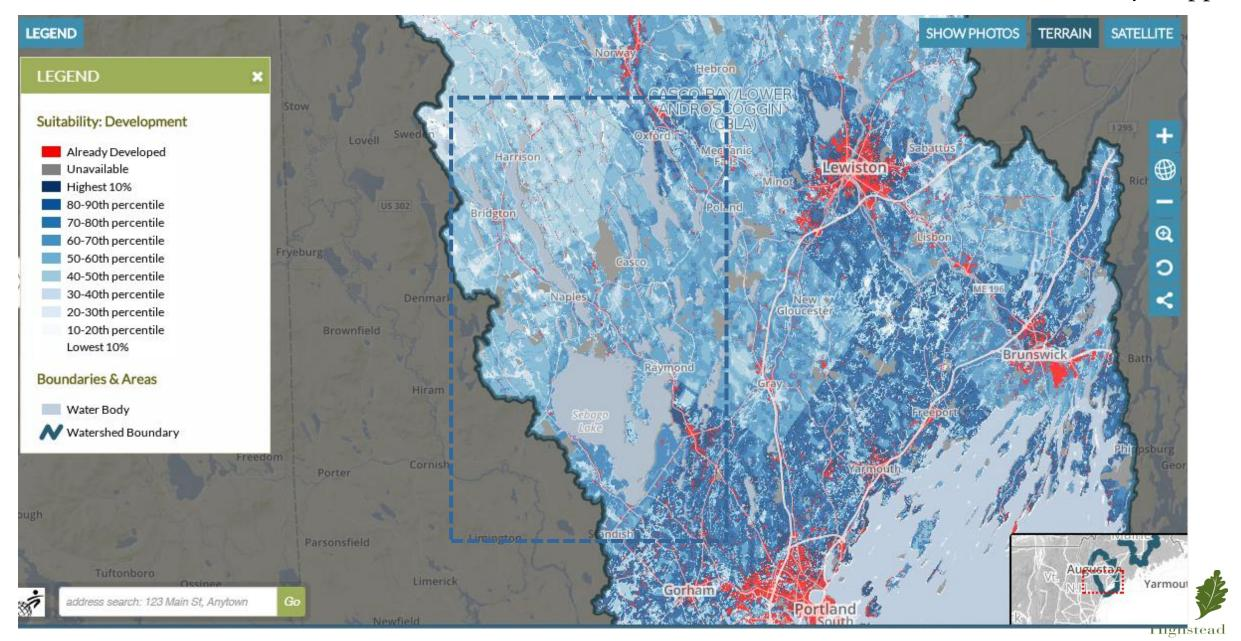


Forest



#### Meyer: Sebago Clean Waters, RCP Gathering

#### Maine Futures Community Mapper

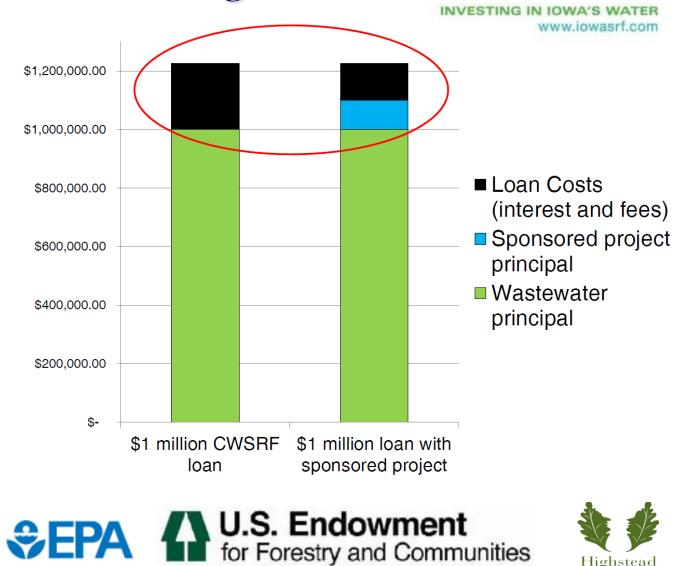


#### Meyer: Sebago Clean Waters, RCP Gathering

hraats

### Clean Water State Revolving Funds





### Identifying Pilot SRF Projects: 1,400 ac in Naples

#### SITE DESCRIPTION

Naples

Sebago

The main parcel possesses the greatest variety of site qualities. With the exception of the western portion bordering the Northwest River and another portion just east of Tiger Hill (both consisting of hydric soils), most of the parcel has well-drained soils with course cobble and small boulder content. Overall, the soils and moderate terrain are conducive to a variety of property uses including home development.

Two substantial wetland complexes, one controlled in part by beavers, offer waterfowl habitat and add an aesthetic water amenity to the forest. The Northwest River shoreline is almost entirely lined with heath, alders and other wetland vegetation—a prime habitat for various species of migratory waterfowl including mallard, pin tail and Canada geese. The forest/wetland transition zone near the river corridor is also favorable for woodcock.



One of two ponds on the main parcel, offering significant wetland habitat, waterfowl hunting and recreational paddling.





Meyer: Sebago Clean Waters, RCP Gathering